Farm for Sale

Busey Farm Brokerage



PIATT COUNTY - FARM FOR SALE

The McCleary Family Farm Trust

Joy L. Johnson, Managing Trustee

114.25+/- Acres located in Sangamon Township, Piatt County, Illinois

Location/General Information

The farm is located at the corner of Township Road 900 E and Township Road 2500 N, 1 mile West of Galesville, IL. 2513 N 900 East Rd, Mansfield, IL 61854.

Legal Description

Frac. SW ¼ except beginning point 764.77' N of Southwest ¼ then W350.00', N185.84', W145', N100', W205', S295' to POB of Section 30, Township 20 North, Range 6 East of the Third Principal Meridian

Lease/Possession

The farm is leased for the 2022 crop year. retain all 2022 crop proceeds.

Contact Information



Jacob Quaid Listing Broker 309-962-2901 Cell: 309-498-8377

Steve Myers Managing Broker/Auctioneer 309-962-2901 Cell: 309-275-4402

busey.com

301 E Cedar St. LeRoy, IL 61752 Phone: 309-962-2901 Fax: 309-962-6026

Platt County FSA Data				
Farm #	6176	Tract #		
Total Acres:	117.40	Tillable Acres:	117.40	
Corn Base:	89.70	Soybean Base:	27.70	
HEL:	NHEL	Program:	PLC - Corn ARC-CO - SB	
PLC Yield Corn:	196	PLC Yield SB:	54	

Real Estate Tax Information				
Parcel ID#	Acres	2022 Assessed Value (Est)	2021 Taxes Payable 2022 (Est)	
06-30-20-006-004-00	114.25	\$74,113.00	\$6,098.96	
Yield History				

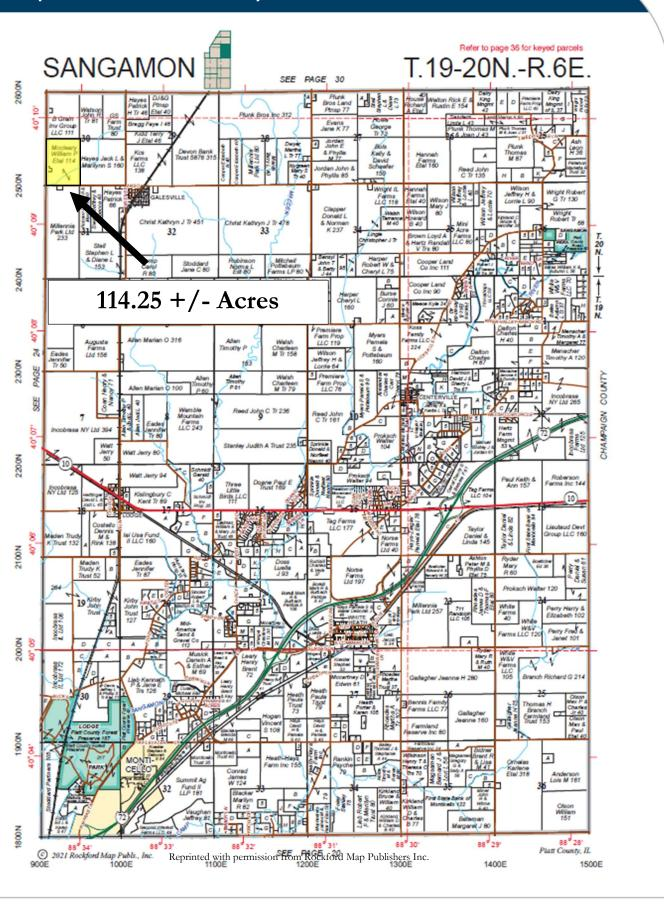
Yield History					
		<u>Corn</u>	SI	<u>3</u>	
2021		N/A	75	5	
2020		N/A	69)	
2019		213	N/	Α	
2018		N/A	76	5	
2017		217	N/	Α	
10 Year Av	erage	214.3	70	.1	
Soil Test Results (KSI Labs)					
2021 nH	63	P1 · 90 K	· 362 ON	1.3 2%	

*30.22 Tons Lime Applied in Fall 2021

Disclaimer: The information contained in this brochure is considered accurate. It is subject to verification and no liability for errors or omissions is assumed. There are no warranties, expressed or implied, as to the information herein contained, and it is recommended that an independent inspection of the property be made by all buyers.

Agency: Busey Farm Brokerage, a division of Busey Bank, its agents, and representatives, are agents of the Seller


Plat Map – The McCleary Farm

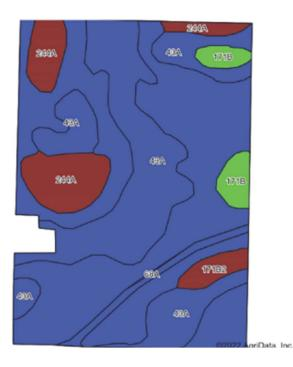


Disclaimer: The information contained in this brochure is considered accurate. It is subject to verification and no liability for errors or omissions is assumed. There are no warranties, expressed or implied, as to the information herein contained, and it is recommended that an independent inspection of the property be made by all buyers.

Agency: Busey Farm Brokerage, a division of Busey Bank, its agents, and representatives, are agents of the Seller

Tract 1: Aerial Map and Soil Information-114.25 Taxable Acres





Soil Code	Soil Description	Acres	Percent of Field	Corn Bu/A	Soy Bu/A	Crop Productivity Index for optimum managment
68A	Sable Silty Clay Loam	57.24	51.7%	192	63	143
43A	Ipava Silt Loam	36.36	32.8%	191	62	142
244A	Hartsbury Silty Clay Loam	11.07	10.0%	182	59	134
171B	Catlin Silt Loam 2-5% slopes	3.73	3.4%	185	58	137
171B2	Catlin Silt Loam, 2-5% slopes, eroded	2.38	2.1%	178	56	131
	Weighted Average			190.1	62	141.3



Licensed Real Estate Broker Corporation

Steve Myers, Managing Broker

Phone: 309-962-2901 Cell: 309-275-4402 steve.myers@busey.com **Jacob Quaid, Broker** Phone: 309-962-2901 Cell: 309-498-8377

iacob.quaid@busey.com