Farm For Sale

Busey Farm Brokerage



CHAMPAIGN COUNTY - FARM FOR SALE BY PRIVATE TREATY

Sutter Trust Farm

37.34 +/- Taxable Acres Ludlow Township, Champaign County, Illinois

Listing Price

37.34 Ac x \$17,500.00/Ac =\$653,450.00

Legal Description

NW1/4 NW1/4 OF Section 20, Township 22 North, 9 East, Champaign County, Illinois

Lease/Possession

The Farm is under lease for 2023.

Contact Information



Steve Myers	Eric Roberts
Managing Broker	Broker
O: 309-962-2901	O: 217-351-6555
C: 309-275-4402	C: 217-772-1082
Email: steve.myers@busey.com	Email: eric.roberts@busey.com

busey.com

3002 W. Windsor Rd., Champaign, IL 61822 Phone: 217-353-7101 Fax: 217-351-2848

Location

The Farm is located on the corner of 3300 N & 1300 E, 5.9 miles North East of Rantoul, IL

Real Estate Tax Information

Parcel ID#	Acres	2021 Assessed Value	2021 Taxes Payable 2022	
14-03-20-100-014	37.3 4	\$24,230.00	\$2,138.32	

Champaign County FSA Information

Farm #	8500	Tract #	408
Total Acres:	38.89	Cropland Acres:	35.73
Corn Base:	18.83	Soybean Base:	16.90
Farm Program:		ARC County-Soy,Coi	rn PLC-none

Price Loss Coverage (PLC) Yields

Corn Yield: 171 Soybean Yield: 56

	Yield History	
	<u>Corn</u>	<u>Soybeans</u>
2022		72
2021	244	
2020		65
2019	194	
2018		74
2017	266	

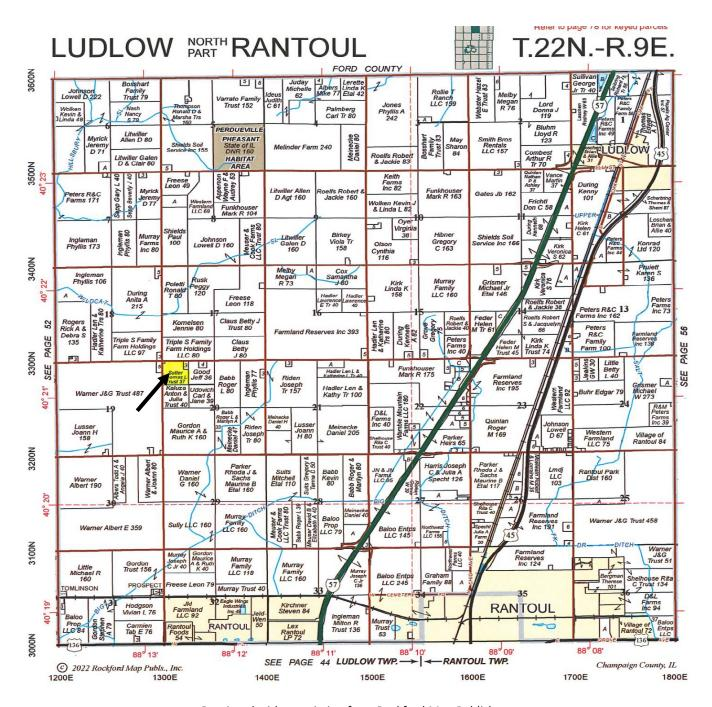
Soil Test Data

pH: 5.8 P: 86.0 K: 173.8

Disclaimer: The information contained in this brochure is considered accurate. It is subject to verification and no liability for errors or omissions is assumed. There are no warranties, expressed or implied, as to the information herein contained, and it is recommended that an independent inspection of the property be made by all buyers. **Agency:** Busey Farm Brokerage, a division of Busey Bank, its agents and representatives, are agents of the Seller

Plat Map - Sutter Trust Farm

For Sale 37.34 +/- Acres

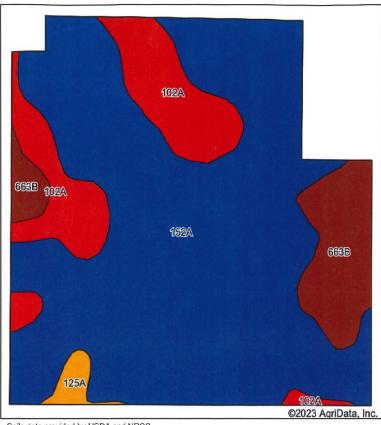


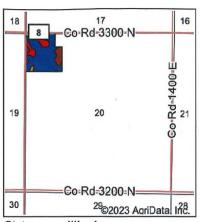
Reprinted with permission from Rockford Map Publishers



Soil Information - Sutter Trust Farm

Soils Map





State: Illinois
County: Champaign
Location: 20-22N-9E
Township: Ludlow

Acres: 37.34
Date: 1/20/2023







Soils data provided by USDA and NRCS.

Area Sy	Area Symbol: IL019, Soil Area Version: 17						
Code	Soil Description	Acres	Percent of field	II. State Productivity Index Legend	Corn Bu/A	Soybeans Bu/A	Crop productivity index for optimum management
152A	Drummer silty clay loam, 0 to 2 percent slopes	27.53	73.7%		195	63	144
102A	La Hogue loam, 0 to 2 percent slopes	5.57	14.9%		162	52	121
**663B	Clare silt loam, 2 to 5 percent slopes	3.75	10.0%		**180	**56	**133
125A	Selma loam, 0 to 2 percent slopes	0.49	1.3%		176	57	129
	Weighted Average			188.3	60.6	139.3	

Table: Optimum Crop Productivity Ratings for Illinois Soil by K.R. Olson and J.M. Lang, Office of Research, ACES, University of Illinois at Champaign-Urbana. Version: 1/2/2012 Amended Table S2 B811

Crop yields and productivity indices for optimum management (B811) are maintained at the following NRES web site: http://soilproductivity.nres.illinois.edu/ ** Indexes adjusted for slope and erosion according to Bulletin 811 Table S3

Soils data provided by USDA and NRCS. Soils data provided by University of Illinois at Champaign-Urbana.



Licensed Real Estate Broker Corporation

Steve Myers, Managing Broker Eric Roberts, Broker

Phone: 309-962-2901 Phone: 217-351-6555

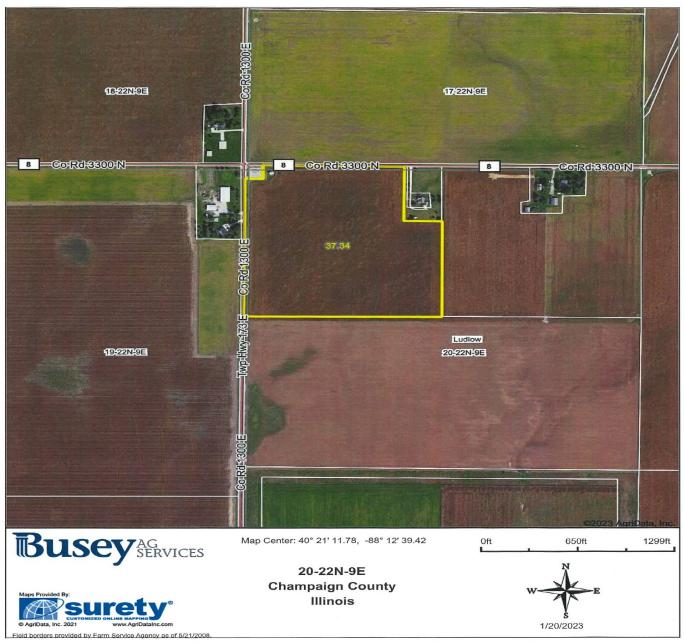
Cell: 309-275-4402 Cell: 217-772-1082

Steve.Myers@busey.com

Eric.Roberts@busey.com

Aerial Map- Sutter Trust Farm

Aerial Map





Licensed Real Estate Broker Corporation

Steve Myers, Managing Broker Eric Roberts, Broker

Phone: 309-962-2901 Phone: 217-351-6555

Cell: 309-275-4402 Cell: 217-772-1082

<u>Steve.Myers@busey.com</u> <u>Eric.Roberts@busey.com</u>