
Farm for Sale

Busey Farm Brokerage



Farm for Sale

Ater Farm 38.0 acres in Whitmore Township, Macon County, Illinois

Location

This farm (Tract #3) is located 1 mile northeast of Oreana at the intersection of Jordan Road and Connors Road.

Legal Description (abbreviated)

Part of the NW 1/4 of the NW 1/4 of Section 11, Township 17N, Range 3E of the 3rd Principal Meridian, Macon County, Illinois

Listing Price

38.0 acres @ \$11,800.00 = \$448,400

Contact Information



Tom Courson, Listing Broker 217-425-8291 Dean Kyburz, Managing Broker 217-425-8290 Kyle Ogden, Broker 217-425-8279 Corey Zelhart, Broker 217-425-4245 Nick Suess, Broker 217-425-8296

busey.com

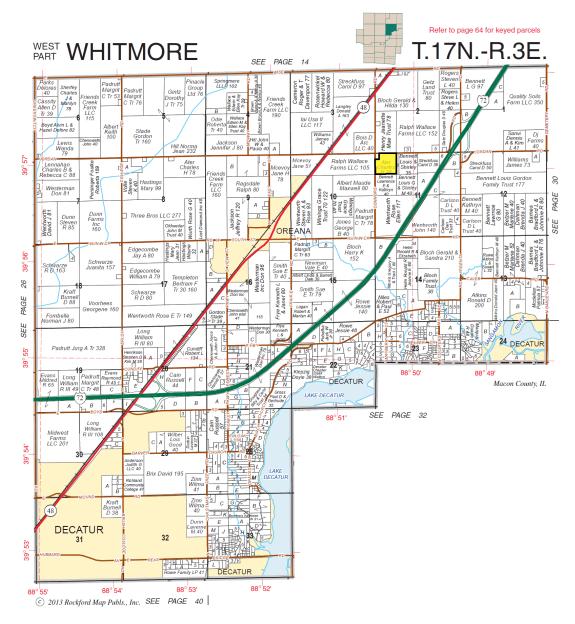
259 E. South Park—Decatur, IL 62523 Phone: 217-425-8340—Fax 217-362-2724

Combined County FSA Data								
Farm #	4766	Tract #	1833					
Total Acres:	38.0	Tillable Acres:	37.59					
Corn Base Acres:	19.1	Soybean Base Ac	cres: 18.5					
HEL/Wetlands:	No	Farm Program:	Open					
Price Loss Coverage (PLC) Yields								
Corn Yield:	160	Soybean Yield:	52					
Real	Estate	Tax Informati	ion					
Real Parcel ID #	Estate Acres	Tax Informati 2014 Assessed Value						
	Acres	2014 Assessed	2013 Taxes					
Parcel ID #	Acres 38.00	2014 Assessed Value	2013 Taxes Payable 2014					
Parcel ID # 18-08-11-100-002	Acres 38.00 Lease/	2014 Assessed Value \$17,450	2013 Taxes Payable 2014					
Parcel ID # 18-08-11-100-002	Acres 38.00 Lease/ ne lease i	2014 Assessed Value \$17,450 Possession	2013 Taxes Payable 2014					
Parcel ID # 18-08-11-100-002 TI	Acres 38.00 Lease/ ne lease i Soil Te	2014 Assessed Value \$17,450 Possession s open for 2015	2013 Taxes Payable 2014 \$1,187.18					

Disclaimer: The information contained in this brochure is considered accurate. It is subject to verification and no liability for errors or omissions is assumed. There are no warranties, expressed or implied, as to the information herein contained, and it is recommended that an independent inspection of the property be made by all buyers. **Agency:** Busey Farm Brokerage, a division of Busey Bank, its agents and representatives, are agents of the Seller

Farm for Sale

Plat Map



Reprinted with permission of Rockford Map Publishers, Inc.



Licensed Real Estate Broker Corporation

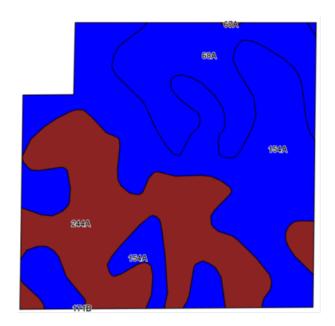
Tom Courson, Listing Broker Dean Kyburz, Managing Broker Kyle Ogden, Broker Corey Zelhart, Broker Nick Suess, Broker Phone 217-425-8291 Phone 217-425-8290 Phone 217-425-8279 Phone 217-425-8245 Phone 217-425-8296

Disclaimer: The information contained in this brochure is considered accurate. It is subject to verification and no liability for errors or omissions is assumed. There are no warranties, expressed or implied, as to the information herein contained, and it is recommended that an independent inspection of the property be made by all buyers. **Agency:** Busey Farm Brokerage, a division of Busey Bank, its agents and representatives, are agents of the Seller

Farm for Sale

Aerial Map and Soil Information





Soil Code	Soil Description	Acres	Percent Tillable	Corn Bu/A	Soybean Bu/A	Crop Productivity Index for optimum management
154A	Flanagan Silt Loam	18.27	48.6%	194	63	144
244A	Hartsburg Silt Loam	12.33	32.8%	182	59	134
68A	Sable Silty Clay Loam	6.99	18.6%	192	63	143
	Weighted Average	37.59		189.7	61.7	140.5



Licensed Real Estate Broker Corporation

Tom Courson, Listing Broker Dean Kyburz, Managing Broker Kyle Ogden, Broker Corey Zelhart, Broker Nick Suess, Broker Phone 217-425-8291 Phone 217-425-8290 Phone 217-425-8279 Phone 217-425-8245 Phone 217-425-8296

Disclaimer: The information contained in this brochure is considered accurate. It is subject to verification and no liability for errors or omissions is assumed. There are no warranties, expressed or implied, as to the information herein contained, and it is recommended that an independent inspection of the property be made by all buyers. **Agency:** Busey Farm Brokerage, a division of Busey Bank, its agents and representatives, are agents of the Seller