
Farm for Sale

Busey Farm Brokerage



Farm for Sale

Ater Farm

77.93 acres in Whitmore Township, Macon County, Illinois

Location

This farm (Tract #2) is located 1 mile northwest of Oreana on Jordan Road.

Legal Description (abbreviated)

Part of the N 1/2 of the NW 1/4 of Section 8, Township 17N, Range 3E of the 3rd Principal Meridian, Macon County, Illinois

Listing Price

77.93 acres @ \$12,000.00 = \$935,160

Contact Information



Tom Courson, Listing Broker 217-425-8291 Dean Kyburz, Managing Broker 217-425-8290 Kyle Ogden, Broker 217-425-8279 Corey Zelhart, Broker 217-425-4245 Nick Suess, Broker 217-425-8296

busey.com

259 E. South Park—Decatur, IL 62523 Phone: 217-425-8340—Fax 217-362-2724

combined county 13A Data							
Farm #	4766	Tract #	7035				
Total Acres:	77.93	Tillable Acres:	76.26				

Corn Base Acres: 38.6 Soybean Base Acres: 37.7

Combined County ESA Data

HEL/Wetlands: No Farm Program: Open

Price Loss Coverage (PLC) Yields

Corn Yield: 160 Soybean Yield: 52

Real Estate Tax Information

Parcel ID # Acres 2014 Assessed 2013 Taxes
Value Payable 2014

18-08-08-200-002 77.93 \$30,107 \$2,060.82

Lease/Possession

The lease is open for 2015

Soil Test Results

West 20 acres—KSI Laboratories (04/10/2012)

pH: 6.3 P1: 108 K: 476

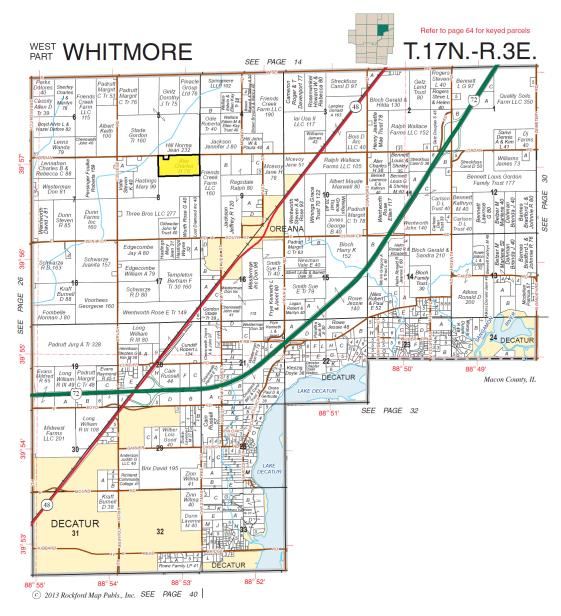
East 60 acres-Midwest Laboratories (10/30/2013)

pH: 6.1 P1: 67 K: 365

Disclaimer: The information contained in this brochure is considered accurate. It is subject to verification and no liability for errors or omissions is assumed. There are no warranties, expressed or implied, as to the information herein contained, and it is recommended that an independent inspection of the property be made by all buyers. **Agency:** Busey Farm Brokerage, a division of Busey Bank, its agents and representatives, are agents of the Seller

Farm for Sale

Plat Map



Reprinted with permission of Rockford Map Publishers, Inc.




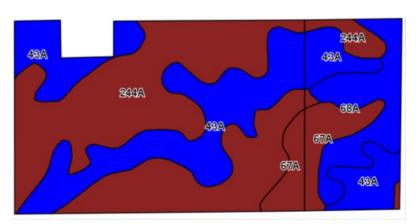
Licensed Real Estate Broker Corporation

Tom Courson, Listing Broker Dean Kyburz, Managing Broker Kyle Ogden, Broker Corey Zelhart, Broker Nick Suess, Broker Phone 217-425-8291 Phone 217-425-8290 Phone 217-425-8279 Phone 217-425-8245 Phone 217-425-8296

Farm for Sale

Aerial Map and Soil Information





	Weighted Average	76.26		186.1	60.3	137.6
67A	Harpster Silty Clay Loam	6.23	8.2%	182	57	133
68A	Sable Silty Clay Loam	7.69	10.1%	192	63	143
43A	Ipava Silt Loam	26.01	34.1%	191	62	142
244A	Hartsburg Silty Clay Loam	36.33	47.6%	182	59	134
Soil Code	Soil Description	Acres	Percent Tillable	Corn Bu/A	Soybean Bu/A	Crop Productivity Index for optimum management



Licensed Real Estate Broker Corporation

Tom Courson, Listing Broker
Dean Kyburz, Managing Broker
Kyle Ogden, Broker
Corey Zelhart, Broker
Nick Suess, Broker
Phone 217-425-8290
Phone 217-425-8279
Phone 217-425-8245
Phone 217-425-8296

Disclaimer: The information contained in this brochure is considered accurate. It is subject to verification and no liability for errors or omissions is assumed. There are no warranties, expressed or implied, as to the information herein contained, and it is recommended that an independent inspection of the property be made by all buyers. **Agency:** Busey Farm Brokerage, a division of Busey Bank, its agents and representatives, are agents of the Seller