Farm for Sale

Busey Farm Brokerage



Farm for Sale

Heil Farm—Macon County 166.93 Acres in Maroa Township

Location

This farm is in two tracts. Tract 1 is located approximately 1 mile East of Maroa, IL on Sawyer Rd. and Tract 2 is located approximately 2 miles East of Maroa on Greenswitch Rd.

Legal Description (abbreviated)

The S 1/2 of the NW 1/4 of Sec. 12, T18N, R2E of the 3rd P.M. and the N 1/2 of the NW 1/4 of sec. 18, T18N, R3E of the 3rd P.M.

Listing Price

166.93 acres x \$10,500/acre \$1,752,765.00 in Total

Lease/Possession

Lease is open for 2020

Contact Information



Tom Courson, Listing Broker 217-425-8291

Corey Zelhart, Broker 217-425-4245 Nick Suess, Broker 217-425-8296 Steve Myers, Managing Broker 309-962-2311

busey.com

259 E. South Park—Decatur, IL 62523 Phone: 217-425-8340—Fax 217-362-2724

County FSA Data							
Farm #	6340	Tract #	336, 6722				
Total Acres:	166.93	Cropland Acres:	164.42				
Corn Base Acres:	82	Soybean Base Acres:	82				

Farm Program: ARC-County

Price Loss Coverage (PLC) Yields

Corn Yield: 162 Soybean Yield: 46

Real Estate Tax Information

Parcel ID #	Acres	2018 Assessed Value	2018 Taxes Payable 2019
10-02-12-100-002*	80	68,135	\$5,006.59
10-03-18-100-001	86.93	48,413	\$3,577.50
* Dwelling and 1 acre will be sold			

Separate.			
	Yield Results	5	
Year	Corn Yield	Soybean Yield	
2018	273.42	77.10	
2017	262.54	72.18	
2016	241.72	70.40	
2015	222.40	73.22	

Disclaimer: The information contained in this brochure is considered accurate. It is subject to verification and no liability for errors or omissions is assumed. There are no warranties, expressed or implied, as to the information herein contained, and it is recommended that an independent inspection of the property be made by all buyers. **Agency:** Busey Farm Brokerage, a division of Busey Bank, its agents and representatives, are agents of the Seller

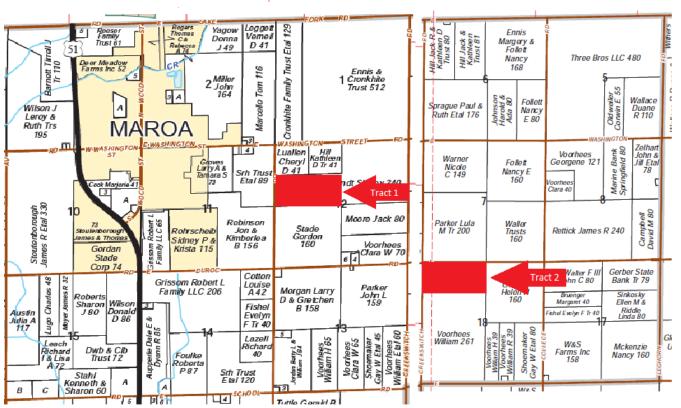
senarate

Farm for Sale

Plat Map—Maroa Township

WEST MAROA T.18N.-R.2E.

PART MAROA T.18N.-R.3E.



Reprinted with permission of Rockford Map Publishers, Inc.



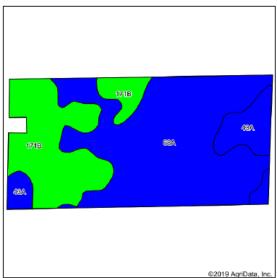
Licensed Real Estate Broker Corporation

Tom Courson, Listing Broker Dean Kyburz, Broker Corey Zelhart, Broker Nick Suess, Broker Steve Myers, Managing Broker Phone 217-425-8291 Phone 217-425-8290 Phone 217-425-8245 Phone 217-425-8296 Phone 309-962-2311

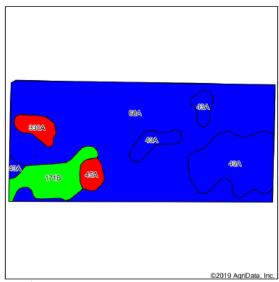
Farm for Sale

Aerial Map and Soil Information





Area Sv	Area Symbol: IL115. Soll Area Version: 15							
Code	Soil Description	Acres	Percent of field	II. State Productivity Index Legend	Com Bu/A	Soybeans Bu/A	Crop productivity index for optimum management	
	Sable slity clay loam, 0 to 2 percent slopes	45.63	58.5%		192	63		143
**171B	Catin silt loam, 2 to 5 percent slopes	23.52	30.2%		**185	"58		"137
43A	Ipava silt loam, 0 to 2 percent slopes	8.81	11.3%		191	62		142
				Weighted Average	189.8	61.4	1	41.1



Code	Soil Description	Acres	Percent of field	II. State Productivity Index Legend	Com Bu/A	Soybeans Bu/A	Crop productivity Index for optimum management
68A	Sable slity clay loam, 0 to 2 percent slopes	58.44	68.8%		192	63	143
43A	Ipava silt loam, 0 to 2 percent slopes	15.90	18.7%		191	62	142
"171B	Catin sit loam, 2 to 5 percent slopes	6.54	7.7%		**185	**58	**137
330A	Peotone slity clay loam, 0 to 2 percent slopes	2.30	2.7%		164	55	123
45A	Denny sit loam, 0 to 2 percent slopes	1.76	2.1%		159	52	118
Weighted Average			189.8	62	141.3		



Licensed Real Estate Broker Corporation

Tom Courson, Listing Broker Dean Kyburz, Broker Corey Zelhart, Broker Nick Suess, Broker Steve Myers, Managing Broker Phone 217-425-8291 Phone 217-425-8290 Phone 217-425-8245 Phone 217-425-8296 Phone 309-962-2311