## Farm for Sale

#### Busey Farm Brokerage



#### Vermilion COUNTY - FARM FOR SALE

#### **Rice Farm**

463.08 +/- Total Acres in Two Tracts Middlefork Township, Vermilion County, Illinois

Listing Price					
Tract 1					
336.13 Ac x \$7,500/Ac = \$2,520,975.00					
	Tract 2				
126.95 Ac x	\$8,100/Ac = \$	1,028,295.00			
	Location				
The Rice Farm is located near Potomac, IL. Tract 1 is located on the Northwest side of Potomac. Tract 2 is located east of Potomac along County Road 840 E.					
l	ease/Possessic	on			
The farm lease is	s open for the 202	1 crop year.			
Contact Information					
<b>Busey</b> BROKERAGE					
Daniel Herriott	Hans Carmien	Steve Myers			
Listing Broker 217-351-2757 C: 217-722-5979	Broker 217-351-2767 C: 217-840-7171	Managing Broker 309-962-2901 C: 309-275-4402			
busey.com					
3002 W. Windsor Rd., Champaign, IL 61822 Phone: 217-353-7101 Fax: 217-351-2848					

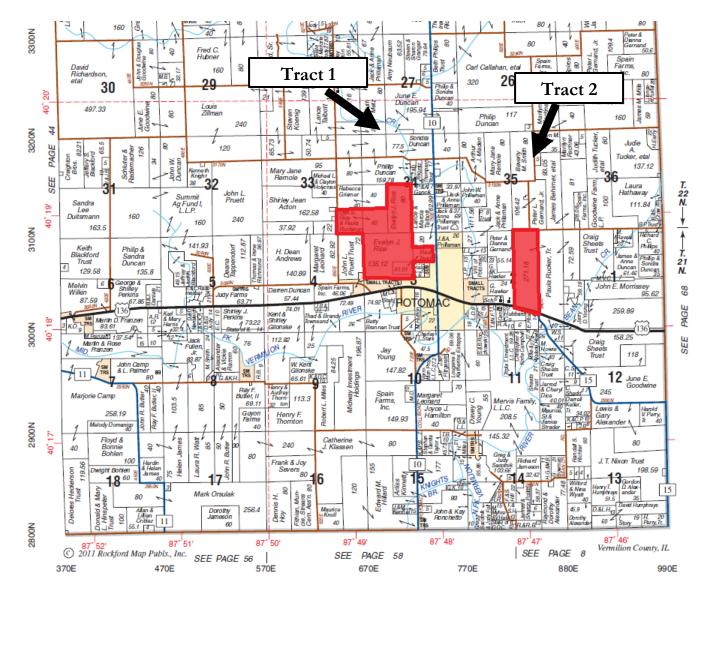
CRP Information – Tract 1
1.51 Ac. @ \$255.60/Acre = \$386.00 - Exp. 2024
4.69 Ac. @ \$300.00/Acre = \$1,407.00 - Exp. 2027
6.19 Ac. @ \$300.00/Acre = \$1,857.00 - Exp. 2027
Real Estate Tax Information – Tract 1

Parcel ID#	Acres	2019 Assessed Value	2019 Taxes Payable 2020		
07-33-400-005	40.00		\$1,073.92		
07-34-300-002	80.00		\$2,006.46		
07-34-300-003	40.00		\$1,139.12		
12-03-100-002	135.12		\$3,828.12		
12-03-100-003	18.00		\$147.78		
12-03-200-002	23.01		\$606.18		
Real Estate Tax Information – Tract 2					

Parcel ID#	Acres	2019 Assessed Value	2019 Taxes Payable 2020
12-02-200-001	79.00		\$2,364.92
12-02-400-009	22.00		\$637.58
12-02-400-014	25.95		\$696.38

**Disclaimer**: The information contained in this brochure is considered accurate. It is subject to verification and no liability for errors or omissions is assumed. There are no warranties, expressed or implied, as to the information herein contained, and it is recommended that an independent inspection of the property be made by all buyers.

#### Plat Map



Reprinted with permission of Rockford Map Publishers, Inc.



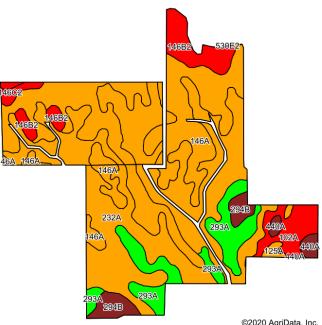
Licensed Real Estate Broker Corporation Busey Farm Brokerage

> Phone: 217-353-7101 Fax: 217-351-2848

**Disclaimer**: The information contained in this brochure is considered accurate. It is subject to verification and no liability for errors or omissions is assumed. There are no warranties, expressed or implied, as to the information herein contained, and it is recommended that an independent inspection of the property be made by all buyers.

#### Aerial Map and Soil Information – Tract 1





ezozo Aqribata, ino

Soil Code	Soil Description	Approximate Acres	Percent of Field	Corn Bu/A	Soy Bu/A	Crop Productivity Index for optimum managment
232A	Ashkum silty clay loam	122.7	43.3%	170	56	127
146A	Elliott silt loam	89.10	31.4%	168	55	125
293A	Andres silt loam	26.86	9.5%	184	59	135
146B2	Elliott silty clay loam	16.67	5.9%	160	52	119
102A	La Hogue loam	11.86	4.2%	162	52	121
294B	Symerton silt loam	8.86	3.1%	177	55	130
440A	Jasper loam	3.52	1.2%	175	57	130
146C2	Elliott silty clay loam	2.46	0.9%	160	52	119
125A	Selma loam	1.39	0.5%	176	57	129
	Weighted Average			170.0	55.5	126.5

### Buseybard BROKERAGE

Licensed Real Estate Broker Corporation

Daniel Herriott Listing Broker

Phone: 217-351-2757 Cell: 217-722-5979 daniel.herriott@busey.com Steve Myers Managing Broker

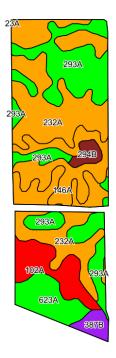
Phone: 309-962-2901 Cell: 309-275-4402 <u>steve.myers@busey.com</u> Hans Carmien Broker

Phone: 217-351-2767 Cell: 217-840-7171 hans.carmien@busey.com

**Disclaimer**: The information contained in this brochure is considered accurate. It is subject to verification and no liability for errors or omissions is assumed. There are no warranties, expressed or implied, as to the information herein contained, and it is recommended that an independent inspection of the property be made by all buyers.

#### Aerial Map and Soil Information – Tract 2





©2020 AgriData, Inc.

Soil Code	Soil Description	Approximate Acres	Percent of Field	Corn Bu/A	Soy Bu/A	Crop Productivity Index for optimum managment
232A	Ashkum silty clay loam	50.46	40.3%	170	56	127
293A	Andres silt loam	32.26	25.8%	184	59	135
146A	Elliott silt loam	15.28	12.2%	168	55	125
102A	La Hogue loam	11.36	9.1%	162	52	121
623A	Kishwaukee silt loam	9.95	7.9%	182	58	135
387B	Ockley silt loam	3.2	2.6%	154	49	114
294B	Symerton silt loam	2.57	2.1%	177	55	130
23A	Blount silt loam	0.08	0.1%	139	47	105
	Weighted Average			173.3	56.2	128.6

# BuseyBarm

Licensed Real Estate Broker Corporation

Daniel Herriott Listing Broker

Phone: 217-351-2757 Cell: 217-722-5979 daniel.herriott@busey.com Steve Myers Managing Broker

Phone: 309-962-2901 Cell: 309-275-4402 steve.myers@busey.com

#### Hans Carmien Broker

Phone: 217-351-2767 Cell: 217-840-7171

hans.carmien@busey.com

**Disclaimer**: The information contained in this brochure is considered accurate. It is subject to verification and no liability for errors or omissions is assumed. There are no warranties, expressed or implied, as to the information herein contained, and it is recommended that an independent inspection of the property be made by all buyers.