Farm for Sale

Busey Farm Brokerage



CHAMPAIGN COUNTY - FARM FOR SALE

Morgan Farm

74.37 +/- Acres South Homer Township, Champaign County, Illinois

Location

The Morgan Farm is located a half mile West of Homer, IL along CR 1025 N. It is located at the southeast corner of CR 1025 N and CR 2600E.

Abbreviated Legal Description

43 acres in the SW 1/4 of Section 8; except the house lot AND the NW 32 acres in the NW 1/4 of Section 17 all in, Township 18 North, Range 14 West of the 2nd Principal Meridian situated in South Homer Township, Champaign County, IL.

Contact Information BROKERAGE Daniel Herriott Matt Rhodes Listing Broker Broker 0: 217-351-2757 0: 217-351-2767 C: 217-722-5979 C: 217-255-2018 busey.com 3002 W. Windsor Rd., Champaign, IL 61822 Phone: 217-353-7101 Fax: 217-351-2848 Steve Myers: Managing Broker O: 309-962-2901 C: 309-275-4402

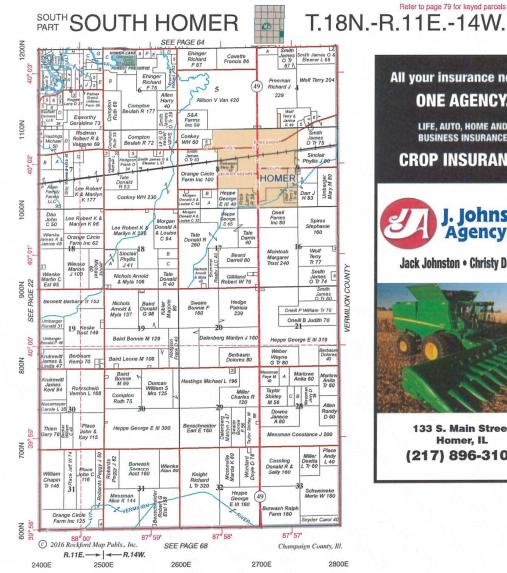
steve.myers@busey.com


Listing Price									
74.37 Acres x \$11,500/Ac = \$855,255									
Lease/Possession									
The farm lease is open for the 2019 crop year.									
Soil Test Results									
KSI – Spring `16	pH: 6.1	P1:38	K: 312						
Real Estate Tax Information									
Parcel ID#	Acres	2017 Assessed Value	2017 Taxes Payable 2018						
26-30-08-300-007	42.87	\$26,070	\$1,966.12						
26-30-17-100-006	31.50	\$19,100	\$1440.48						
Yield History									
		<u>Corn</u>	<u>Soybeans</u>						
2017		215	-						
2016		-	80						
2015		199	-						
2014		-	73						
2013		206	-						

Disclaimer: The information contained in this brochure is considered accurate. It is subject to verification and no liability for errors or omissions is assumed. There are no warranties, expressed or implied, as to the information herein contained, and it is recommended that an independent inspection of the property be made by all buyers.

Agency: Busey Farm Brokerage, a division of Busey Bank, its agents and representatives, are agents of the Seller

Plat Map





Reprinted with permission of Rockford Map Publishers, Inc.



Licensed Real Estate Broker Corporation Busey Farm Brokerage

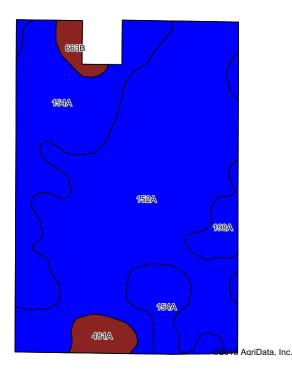
> Phone: 217-353-7101 Fax: 217-351-2848

Disclaimer: The information contained in this brochure is considered accurate. It is subject to verification and no liability for errors or omissions is assumed. There are no warranties, expressed or implied, as to the information herein contained, and it is recommended that an independent inspection of the property be made by all buyers.

Agency: Busey Farm Brokerage, a division of Busey Bank, its agents and representatives, are agents of the Seller

Aerial Map and Soil Information





Soil Code	Soil Description	Estimated Acres	Percent of Field	Corn Bu/A	Soy Bu/A	Crop Productivity Index for optimum managment
152A	Drummer silty clay loam	45.53	61.3%	195	63	144
154A	Flanagan silt loam	21.99	29.6%	194	63	144
198A	Elburn silt loam	3.13	4.2%	197	61	143
481A	Raub silt loam	2.28	3.0%	183	58	134
663B	Clare silt loam	1.44	1.9%	180	56	133
	Weighted Average			194.1	62.6	143.4



Licensed Real Estate Broker Corporation

Daniel Herriott Listing Broker

Phone: 217-351-2757

Cell: 217-722-5979

daniel.herriott@busey.com

Matt Rhodes Broker

Phone: 217-351-2767 Cell: 217-255-2018 matt.rhodes@busey.com

Disclaimer: The information contained in this brochure is considered accurate. It is subject to verification and no liability for errors or omissions is assumed. There are no warranties, expressed or implied, as to the information herein contained, and it is recommended that an independent inspection of the property be made by all buyers.

Agency: Busey Farm Brokerage, a division of Busey Bank, its agents and representatives, are agents of the Seller